

DOP file no:.....

Section 73A EP&A Act submission

Part A. Council to complete

NSW GOVER

Subject:

Lake Macquarie City Council Local Environment Plan 2014 (LMLEP 2014) - Heritage Schedule Administrative Amendment.

Report requesting the making of amending local environmental plan under section 70 and section 73A.

Background:

Lake Macquarie City Council resolved on 10 July 2017 to amend the Lake Macquarie City Council Local Environmental Plan 2014 and to request that the Minister for Planning make the plan under section 70 and section 73A of the Environmental Planning and Assessment Act 1979. The draft amending plan is attached (see Attachment 1).

The land to which this amendment applies is listed in Attachment 2.

Why there is a need for the amendment:

Please see Attachment 3 for reasoning of proposed amendments.

What the amendment does:

Please see Attachment 4 for details of proposed amendments.

Why the amending plan is suitable to be made in accordance with section 73A:

Please see Attachment 5 for justification of proposed amendments.

The council requests that the Minister agree to make draw	ft Lake Macquarie Local Environment Plan 2014
Signed:	Date: 12 July 2017
Name: Samantha Hardie	Position: Student Landuse Planner
On behalf of: Lake Macquarie City Council	
Section 73A EP&A Act submission	

DOP file no:



Section 73A EP&A Act submission

Part B. Department of Planning use only

Date of referral to LEP Review Panel: (Insert date)

Department position:

The draft LEP amendment has been considered by the Department and it is satisfied that the amendment can be considered as a minor amendment under section 73A (see advice tagged 'A').

Parliamentary Counsel opinion:

The Parliamentary Counsel has provided an opinion indicating that the plan may legally be made (tagged **'B').**

Recommendation:

It is recommended that the Minister:

- (b) authorise the Department to advise council of the Minister's decision.

Date:	······		
Signed:		Name'	
Position:	for Director-General		

Attachment 1 – Council Resolution



Determinations of the City Strategy Committee Monday 10 July 2017

Council Chambers Speers Point

Deputy Mayor Councillor Wendy Harrison, who presided; and Councillors Brian Adamthwaite, Kevin Baker, David Belcher, Christine Buckley, Luke Cubis, Colin Grigg, Nick Jones, Barney Langford, Jason Pauling and Adam Shultz.

Apologies: Officers:

Present:

Mayor, Councillor Kay Fraser and Councillor John Gilbert.

Morven Cameron Acting General Manager Laura Kendall Acting Director Community Development **Tony Farrell Director City Strategy** Amanda Colbey **Director Operations** Sharon Pope Manager Integrated Planning Greg Field Acting Manager Development Assessment & Compliance John Ferguson Manager Community Planning Alice Howe Manager Sustainability Helen Plummer Section Manager Infrastructure Assets Kate Cramp Manager Property & Business Development Angela Lamb Acting Governance Officer Kate Davies **Public Relations** Amy De Lore **Public Relations**

Your City Strategy Committee wishes to report having met in the Council Chambers Speers Point on Monday 10 July 2017 at 5:34pm.

Councillor Jason Pauling declared a less than significant, non-pecuniary interest in item 17STRAT033 – Draft Amendment to LMLEP 2014 – Schedule 5 Environmental Heritage, advising that persons are known to him.

17STRAT033 Draft Amendment to LMLEP 2014 - Schedule 5 Environmental Heritage

Folder No: F2015/00090/02

Report By: Student Landuse Planner - Samantha Hardie

36

Moved. Cr. Baker Seconded. Cr. Belcher Council:

Council:

- A. Supports the proposed amendments to Schedule 5 and the Heritage Map within *Lake Macquarie Local Environmental Plan 2014*, as contained in Attachment 1.
- B. Submits a request to the Department of Planning and Environment to make the Local Environmental Plan, in accordance with the provisions of Section 73A of the *Environmental Planning and Assessment Act, 1979*, that addresses the matters contained in Attachment 1.
- C. Notifies the Office of Environment and Heritage of the amendments to Schedule 5 and the Heritage Map

In accordance with Section 375A of the Local Government Act 1993 a division took place.

For the MotionAgainst the MotionCr. AdamthwaiteCr. LangfordCr. PaulingCr. PaulingCr. HarrisonCr. BakerCr. BelcherCr. BuckleyCr. CubisCr. GriggCr. JonesCr. Shultz(carried)Carried

(Carried)

Attachment 2 – Land to which this amendment applies

Subject Land:	Land Owner	
475-477 Lake Road, Argenton	Mr L Papadopoulos	
Lots 1 and 2 DP 125686	Mr K E Peterson and Mrs W L Peterson	
531A Lake Road, Argenton	Lake Macquarie City Council	
Lot3, DP 577566		
House "Alida" – Lakeview Road, Boolaroo	Mr M H Gooch	
Lot 4, Section M, DP 3494		
3-9 Clarke Street, Catherine Hill Bay	Mr D M Goodsall and Mrs E L Goodsall	
Lots 84-87 DP 33470	Mrs S M Whyte	
	Ms L J Hale	
	Ms J M Hall	
19-21 Clarke Street, Catherine Hill Bay	Mr A Morris and Ms M M Davey	
Lots 79 and 78 DP 222717	Mr D P Hawcroft	
23, 25 and 27 Clarke Street, Catherine Hill Bay	Mr W De Marco and Wade Developments Supperannuation Fund Pty Ltd	
Lots 1, 3 and 5, Section F, DP 163	Mrs C M Johnson	
Four Pines Cottage – 75 Flowers Drive,	H and K Super Management Pty Ltd	
Catherine Hill Bay Lots 5 and 7 DP 1180181	Minister of the National Parks and Wildlife Act 1974	
300 and 304-308 Charlestown Road, Charlestown	Mrs J Borg	
Lots 2 and 4-6 DP 33470	Mrs K G Skelton	
	Mr B P Carberry and Ms L R Cullen	
890A Freemans Drive, Freemans Waterhole	Lake Macquarie City Council	
Lot 80, DP 610602		
Cardiff Railway Workshops – 460 Main Road, Glendale	Rail Corporation New South Wales	
Lot 100 DP 854050		
29 Helens Street, Holmesville	Uniting Church in Australia Property Trust (NSW)	
Lot 16, Section N, DP 3442		
15 Haddon Crescent, Marks Point	Mr A P Lynch	
Lot 12 DP 1213011		
Morisset High School	NSW Department of Education and Communities	
133 Bridge Street, Morisset		
Lot 3, Section 40, DP758707		

Morisset Hospital – 84 Bridge Street, Morisset	Health Administration Corporation		
Lot 1 DP 880557			
Coast Guard	Land and Property Management Authority		
Station - 3a Lambton Parade, Swansea Heads			
Lot 548 DP 39981			
Teralba Cemetary – 62 and 64 Pitt Street, and 16 Cockle Crescent, Teralba	McCloy Teralba Pty Ltd		
Lots 429, 430 and 441, DP 1228495			
Dobell House – 47 Dobell Drive, Wangi Wangi	Sir William Dobell Memorial Committee		
Lot 13 DP 8840			
Wangi Power Station Complex	Centennial Fassifern Pty Limited		
Lots 100 and 101, DP 880089; Lots 2, 3, 4	IJ McDonald Pty Ltd		
and 6 DP810981, Lots 1, 2, 3 and 4 DP 1229937	Land And Property Management Authority		
1220001	Ms M J Hall		
	Mr A R Tierney and Mrs E M Tierney		
5 and 7 Hyndes Street, West Wallsend	Trustees of the Roman Catholic Church		
Lots 1 and 2, DP 1230885			
Awaba Railway Station Cottage – Lot 1 DP 1191531	Railcorp Property and Rail Corporation New South Wales		
Fossil Tree Sections – Venetia Avenue, Blackalls Parks	Mr C E Wilkinson and Mrs K A Wilkinson		
Lot 6, DP 12604			
Nature Reserve – Burton Road, Tingira Heights	National Parks and Wildlife Service (Hurstville)		
Lots 180 DP 755233			
127, 129 and 129A Marine Parade, Nords Wharf	Mr R P J Morante		
Lots 4, 5 and 6, DP 23483	Ms J M Smith		
	Mr J M Macgregor and Ms J A Macgregor and Ms F J Macgregor and Ms A N Macgregor		

Attachment 3 – Reasons for proposed amendments

475-477 Lake Road, Argenton	Change in address listing format
Lots 1 and 2 DP 125686 531A Lake Road, Argenton Lot3, DP 577566	Item has been relocated with development approval from Council, from 890A Freemans Drive, Freemans Waterhole, to 531A Lake Road, Argenton. Both sites are owned by Lake
House "Alida" – Lakeview Road, Boolaroo Lot 4, Section M, DP 3494	Macquarie City Council Updated address
3-9 Clarke Street, Catherine Hill Bay	
Lots 84-87 DP 33470	Change in address listing format
19-21 Clarke Street, Catherine Hill Bay Lots 79 and 78 DP 222717	Change in address listing format
23, 25 and 27 Clarke Street, Catherine Hill	Change in address listing format.
Bay Lots 1, 3 and 5, Section F, DP 163	Police lockup destroyed in bushfire. The amendment seeks to align listing with remaining items.
Four Pines Cottage – 75 Flowers Drive, Catherine Hill Bay Lots 5 and 7 DP 1180181	Item affected by bushfire. The house was destroyed and three of the four pines have also been killed. The amendment seeks to align the listing with the surviving item.
300 and 304-308 Charlestown Road, Charlestown Lots 2 and 4-6 DP 33470	Change in property description due to a subdivision.
890A Freemans Drive, Freemans Waterhole Lot 80, DP 610602	Item has been relocated with development approval from Council, from 890A Freemans Drive, Freemans Waterhole, to 531A Lake Road, Argenton. Both sites are owned by Lake Macquarie City Council
Cardiff Railway Workshops – 460 Main Road, Glendale Lot 100 DP 854050	Change in property description due to a subdivision.
29 Helens Street, Holmesville Lot 16, Section N, DP 3442	Incorrect address listing
15 Haddon Crescent, Marks Point Lot 12 DP 1213011	Change in property description due to a subdivision.
Morisset High School 133 Bridge Street, Morisset Lot 3, Section 40, DP758707	Incorrect address
Morisset Hospital – 84 Bridge Street, Morisset	This amendment is to align the listing under

Lot 1 DP 880557	the LMLEP 2014 Schedule 5 to the State Heritage register.		
Coast Guard Station - 3a Lambton Parade, Swansea Heads Lot 548 DP 39981	Incorrect address		
Teralba Cemetary – 62 and 64 Pitt Street, and 16 Cockle Crescent, Teralba Lots 429, 430 and 441, DP 1228495	Change in property description due to a subdivision.		
Dobell House – 47 Dobell Drive, Wangi Wangi Lot 13 DP 8840	Property has now been listed as a State significant Heritage item, with an additional portion to protect the view from the property.		
Wangi Power Station Complex Lots 100 and 101, DP 880089; Lots 2, 3, 4 and 6 DP810981, Lots 1, 2, 3 and 4 DP 1229937	Change in property description due to a subdivision.		
5 and 7 Hyndes Street, West Wallsend Lots 1 and 2, DP 1230885	Change in property description due to a subdivision.		
Awaba Railway Station Cottage – Lot 1 DP 1191531	This amendment is to align the listing under the LMLEP 2014 Schedule 5 as per Sydney Trains s170 register listing		
Fossil Tree Sections – Venetia Avenue, Blackalls Parks Lot 6, DP 12604	Item has been removed, with approval		
Nature Reserve – Burton Road, Tingira Heights Lots 180 DP 755233	Spelling mistake.		
127, 129 and 129A Marine Parade, Nords Wharf Lots 4, 5 and 6, DP 23483	Heritage map layer to be removed, as item is no longer a listed item under Schedule 5		

Attachment 4 – Details of proposed amendments

475-477 Lake Road, Argenton	Amend Address from 475-477 Lake Road to		
Lots 1 and 2 DP 125686	475 and 477 Lake Road		
531A Lake Road, Argenton	Insert 531A Lake Road, Argenton		
Lot3, DP 577566	Lot 3, DP 577566		
House "Alida" – Lakeview Road, Boolaroo Lot 4, Section M, DP 3494	Amend address from Lakeview Road to 48 Lakeview Road		
3-9 Clarke Street, Catherine Hill Bay	Amend Address from 3-9 Clarke Street to 3,5,7 and 9 Clarke Street		
Lots 84-87 DP 33470	Amend Property description from Lots 84-87, DP 222717 to Lots 84, 85, 86, and 87, DP 222717		
19-21 Clarke Street, Catherine Hill Bay Lots 79 and 78 DP 222717	Amend Address from 19-21 Clarke Street to 19 and 21 Clarke Street		
23, 25 and 27 Clarke Street, Catherine Hill Bay	Amend Address from 23-27 Clarke Street to 23, 25 and 27 Clarke Street		
Lots 1, 3 and 5, Section F, DP 163	Amend Item Name from Police Station and Lock up to Police Station		
Four Pines Cottage – 75 Flowers Drive,	Amend address from 4 and 75 Flowers Drive to Four Pines Cottage and 75 Flowers Drive		
Catherine Hill Bay Lots 5 and 7 DP 1180181	Amend description to remove house and reduce to 1 Pine and archaeological deposit, due to the others being destroyed by fire		
300 and 304-308 Charlestown Road, Charlestown	Amend Address from 300 and 304-308 Charlestown Road to 300, 304,306 and 308 Charlestown Road		
Lots 2 and 4-6 DP 33470	Amend Property Description from Lots 2 and 4- 6, DP 33470 to Lots 2, 4, 5 and 6, DP 33470		
890A Freemans Drive, Freemans Waterhole Lot 80, DP 610602	Remove from Schedule 5 as item has been removed with Council consent		
Cardiff Railway Workshops – 460 Main Road, Glendale	Amend Address from 460 Main Road to 65, 94A, 94B and 94 Glendale Drive		
Lot 100 DP 854050	Amend property description from Lot 100, DP 1100258 to Lots 1,2,3 and 4, DP 1222625		
29 Helens Street, Holmesville Lot 16, Section N, DP 3442	Amend Address from 29 Helens Street to 29 St Helen Street		
15 Haddon Crescent, Marks Point Lot 12 DP 1213011	Amend property description from Lot 1 DP 124241 to Lot 12 DP 1213011		
Lot 12 DP 1213011 Morisset High School 133 Bridge Street, Morisset Lot 3, Section 40, DP758707	Amend Address from 33 Bridge Street, to 133 Bridge Street		

Morisset Hospital – 84 Bridge Street, Morisset	Amend Item name to match the State Heritage Register, remove the Maximum security division and Pourmalong Dam
Lot 1 DP 880557	Amend the address as per the State Heritage Register Amend the Property description as per the State Heritage Register to remove lot 2
Coast Guard	
Station - 3a Lambton Parade, Swansea Heads	Amend Address from 3a Lambton Parade to 2b Wallsend Street
Lot 548 DP 39981	
Teralba Cemetary – 62 and 64 Pitt Street, and 16 Cockle Crescent, Teralba	Amend address from 20 Pitt Street to 62 and 64 Pitt Street, and 16 Cockle Crescent
Lots 429, 430 and 441, DP 1228495	Amend Property description from Lot 31 DP 858667 to Lots 429, 430 and 441 DP 1228495
Dobell House – 47 Dobell Drive, Wangi Wangi	Amend significance from local to state, as per the State Heritage Register.
Lot 13 DP 8840	Amend property description to include Part Lot 7332 DP 1164228, as per State Heritage Register listing (See Attachment 1)
Wangi Power Station Complex	
Lots 100 and 101, DP 880089; Lots 2, 3, 4 and 6 DP810981, Lots 1, 2, 3 and 4 DP 1229937	Amend Property Description from; Lots 100 and 101, DP 880089; Lots 2–6, DP 810981, to Lots 100 and 101, DP 880089, Lots 2, 3, 4 and 6 DP810981, Lots 1, 2, 3 and 4, DP 1229937
5 and 7 Hyndes Street, West Wallsend	Amend Address from 5 Hyndes Street to 5 and 7 Hyndes Street
Lots 1 and 2, DP 1230885	Amend Property Description from Lots 15 and 16 Section G DP 2252 ; Lots 1 & 2 DP 500232, to Lots 1 and 2, DP 1230885
Awaba Railway Station Cottage – Lot 1 DP 1191531	Amend property description to Part Lot 1 DP 1191531, as per Sydney Trains s170 register listing
Fossil Tree Sections – Venetia Avenue, Blackalls Parks Lot 6, DP 12604	Remove from Schedule 5 as item has been removed
Nature Reserve – Burton Road, Tingira Heights Lots 180 DP 755233	Amend suburb spelling from Tingara to Tingira.
127, 129 and 129A Marine Parade, Nords Wharf	
Lots 4, 5 and 6, DP 23483	Remove heritage map layer

The Lake Macquarie Local Environment Plan 2014 Schedule 5 will be amended as shown below. A red strikethrough indicates a deletion, while *blue italics* indicate an insertion.

Part 1 Heritage items

Suburb	Item name	Address	Property description	Significance	ltem no
Argenton	Church hall and Anglican Church	475 <i>— and</i> 477 Lake Road	Lots 1 and 2, DP 125686	Local	1
Argenton	Headframe from West Wallsend (No1) Colliery	531A Lake Road	Lot 3, DP 577566	Local	249
Boolaroo	House "Alida"	48 Lakeview Road	Lot 4, Section M, DP 3494	Local	24
Catherine Hill Bay	Cottages	3-9 3, 5, 7 and 9 Clarke Street	Lots <mark>84-87</mark> 84, 85, 86 and 87, DP 222717	Local	42
Catherine Hill Bay	Cottages	19-21-19 and 21 Clarke Street	Lots 78 and 79, DP 222717	Local	45
Catherine Hill Bay	Police station and lock up	23, – 25 and 27 Clarke Street	Lots 1, 3 and 5, Section F, DP 163	Local	46
Catherine Hill bay	House and 4 1 Norfolk Pine <mark>s</mark> and	<mark>4</mark> Four Pines and 75 Flowers Drive	Lots 5 and 7, DP 1180181	Local	50
	archaeological deposit	Bille			
Charlestown	Miners' cottages	300 and 304- 308 , <i>304, 306 and 308</i> Charlestown Road	Lots 2 and 4-6 , <i>4 and 6</i> , DP 33470	Local	59
Freemans Waterhole	Headframe former mining museum	890A Freemans Drive	Lot 80, DP 610602	Local	97
Glendale	Cardiff railway workshops	460 Main Road 65, 94a, 94b and 94 Glendale Drive	Lot 100, DP 1100258-Lots 1, 2, 3 and 4 DP 1222625	Local	98
Holmesville	Former Uniting Church	29 <i>St</i> Helen <mark>s</mark> Street	Lot 16, Section N, DP 3442	Local	241
Marks Point	House	15 Haddon Crescent	Lot 1, DP 124241 -12, DP 1213011	Local	229
Morisset	Morisset High School	<mark>33-</mark> 133 Bridge Street	Lot 3, Section 40, DP 758707	Local	117
Morisset	Morisset Hospital precinct, including: wards 5 and 6, ward 9 (clinical department), wards 10, 12 and 17 (general	84 Bridge Street	Lot <mark>s</mark> 1 and 2 , DP 880557	State	118

	psychiatry), recreation hall, the main store, residence nos 1 and 3, cottage row (residence nos 16–21), maximum security division, and the chapel, and water supply dam— Pourmalong Creek				
Swansea	Coast guard	3a Lambton	Lot 548, DP	Local	159
Heads	station	Parade-2b Wallsend Street	39981		
Teralba	Teralba Cemetery Billygoat Hill	20 Pitt Street 62 and 64 Pitt Street, 16 Cockle Crescent	Lot 31, DP 858667 Lots 429, 430 and 441, DP 1228495,	Local	163
Wangi Wangi	House "Dobell House"	47 Dobell Drive	Lot 13, DP 8840 and Part Lot 7332 DP 1164228	Local-State	190
Wangi Wangi	Wangi Power Station Complex		Lots 100 and 101, DP 880089; Lots 2– 6, 3, 4 and 6, DP 810981, Lots 1, 2, 3 and 4 DP 1229937	State	191
West Wallsend	Catholic Church and Convent	5 <i>and</i> 7 Hyndes Street	Lots 15 and 16 Section G DP 2252 ; Lots 1 & 2 DP 500232	Local	209
			Lots 1 and 2, DP 1230885		

Part 3 Archaeological sites

Suburb	Item name	Address	Property description	Significance	e Item no
Awaba	Railway station cottage	Off Adelaide Street	Within rail corridor Part Lot 1, DP 1191531	Local	A1
Blackalls Park	Fossil Tree Sections	Venetia Avenue	Lot 6, DP 12604	Local	A3

Tingara-TingiraNature reserveBurton RoadHeightsand being permianfossil insecthorizon

Lot 180, DP Local 755233 and area from Belmont to Warners Bay depicted on Map prepared by OLEM Knight, titled Permian Fossil Horizon Belmont— Warners Bay 1949 (Records of the Australian Museum 1950)


Maps

The following properties require map layer amendments as listed below

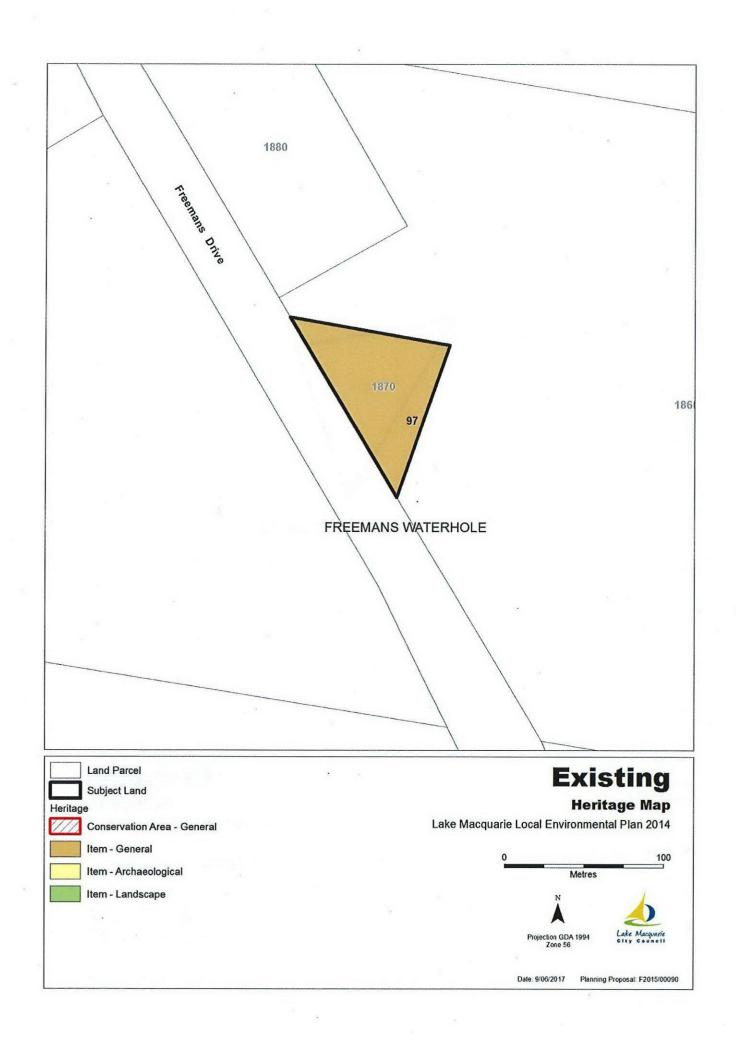
- 890A Freemans Drive, Freemans Waterhole
- 531A Lake Road, Argenton
- 23 Venetia Avenue, Blackalls Park
- 47 Dobell Drive, Wangi Wangi
- 127, 129 and 129A Marine Parade, Nords Wharf

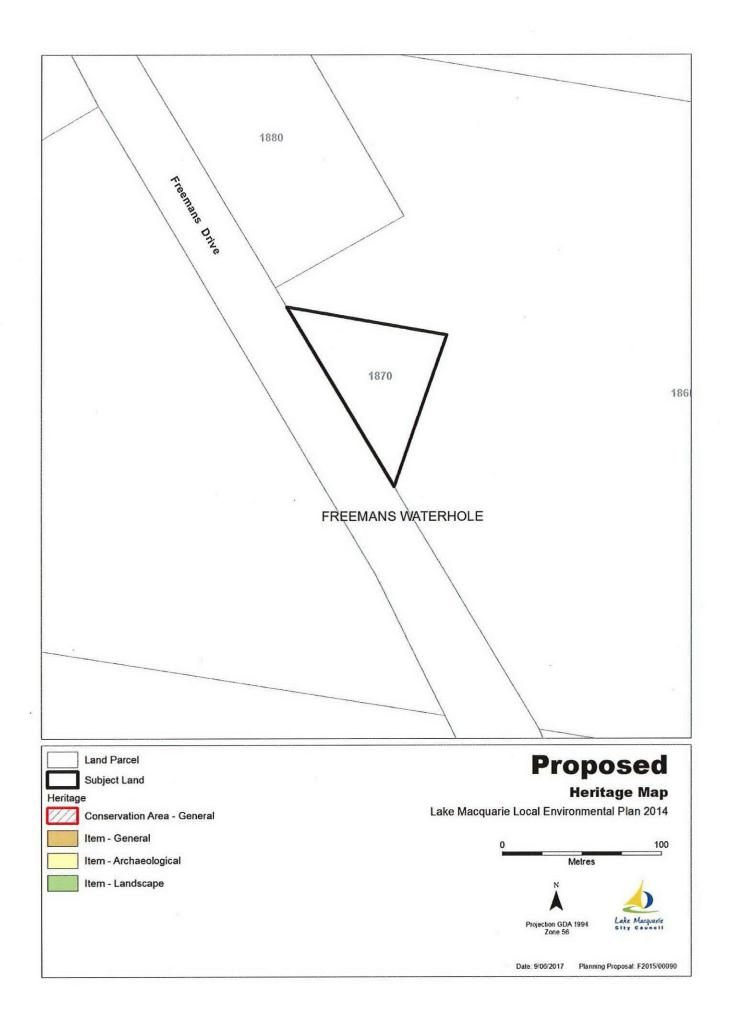
A10

Item 97 - Freemans Water Hole




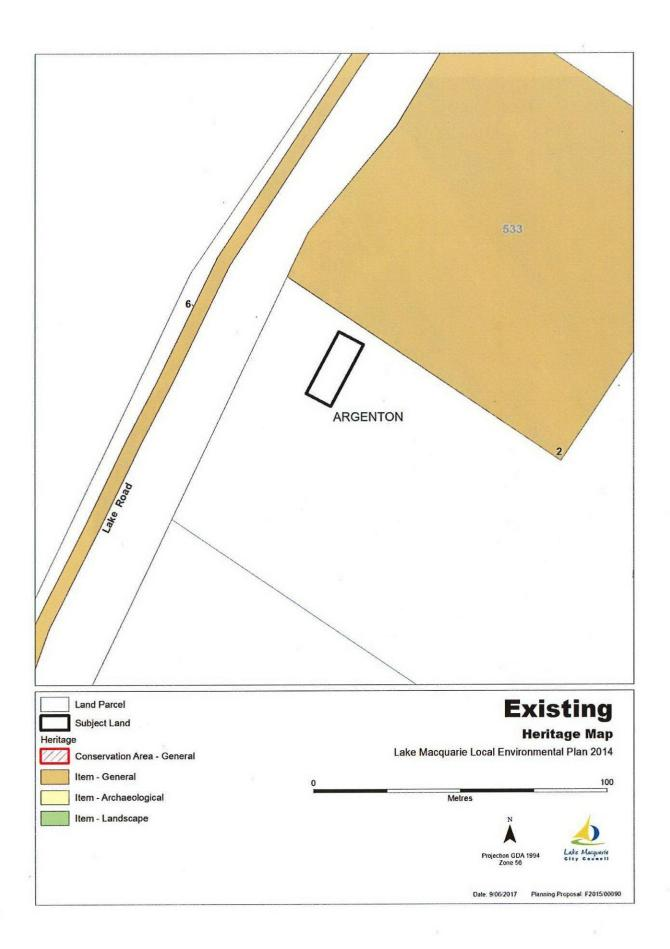
Date: 9/06/2017 Planning Proposal: F2015/00090

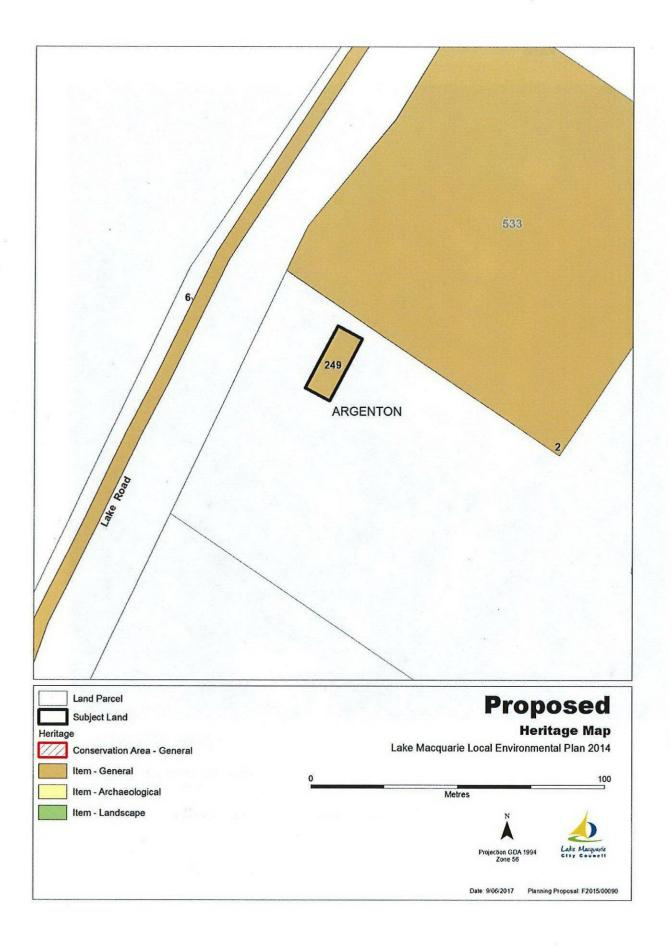




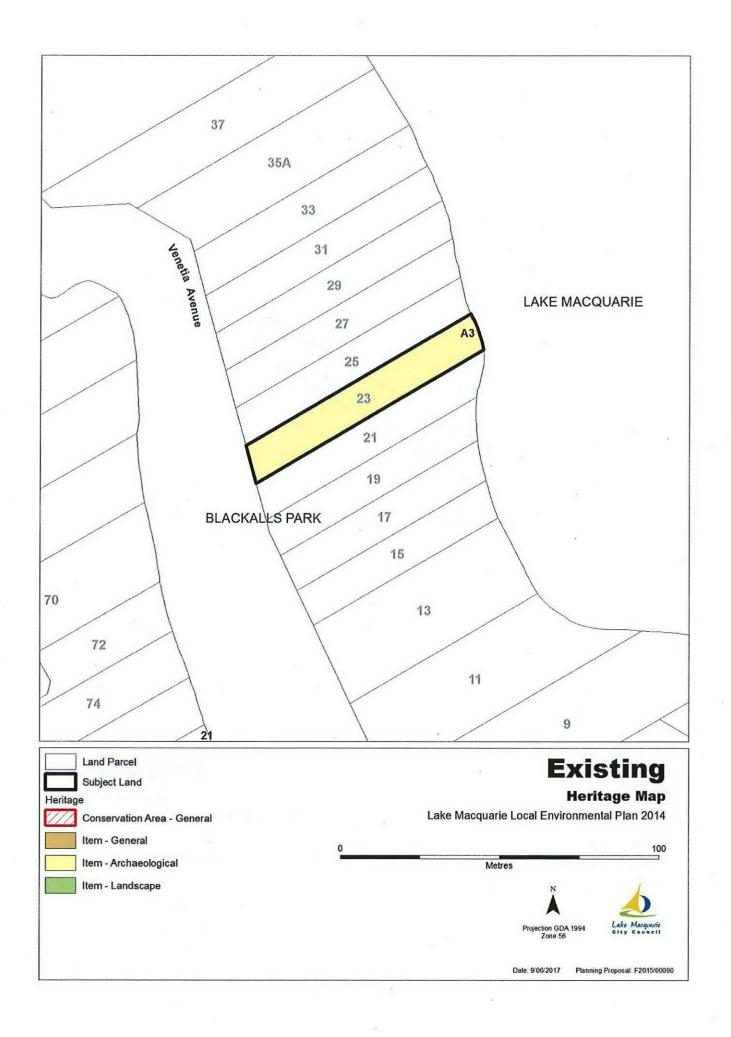
Item 249 – Argenton

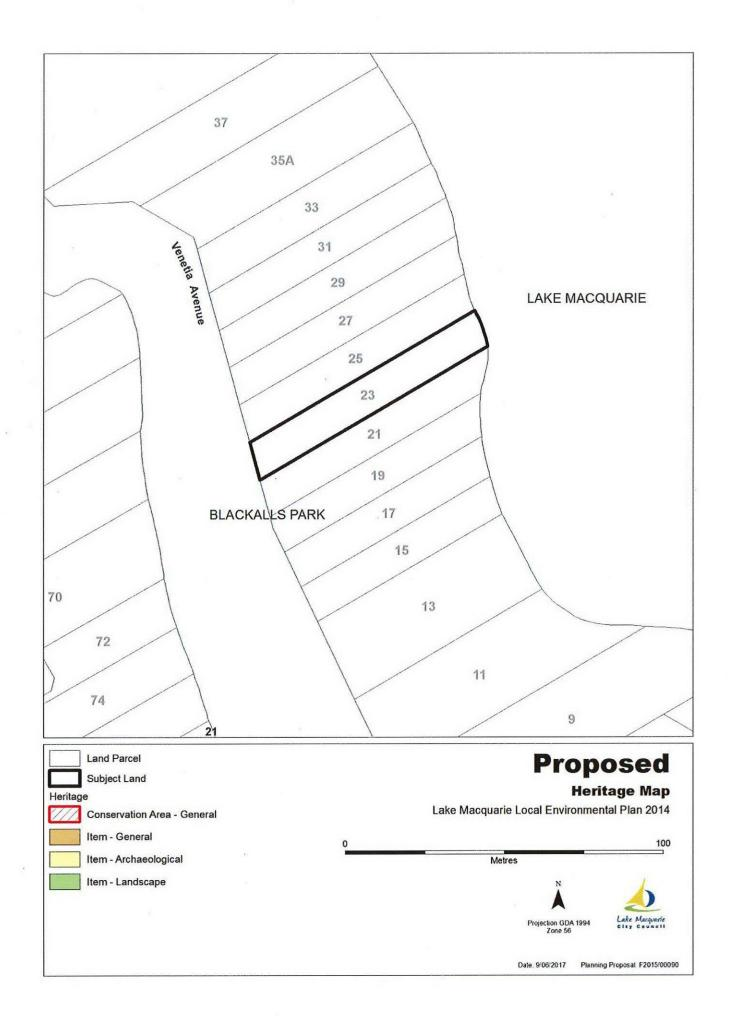




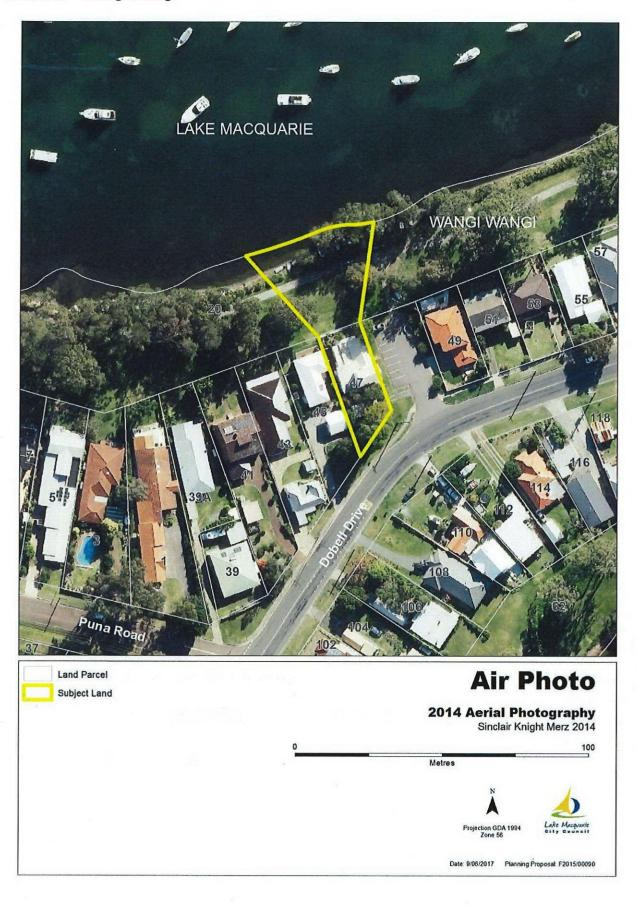


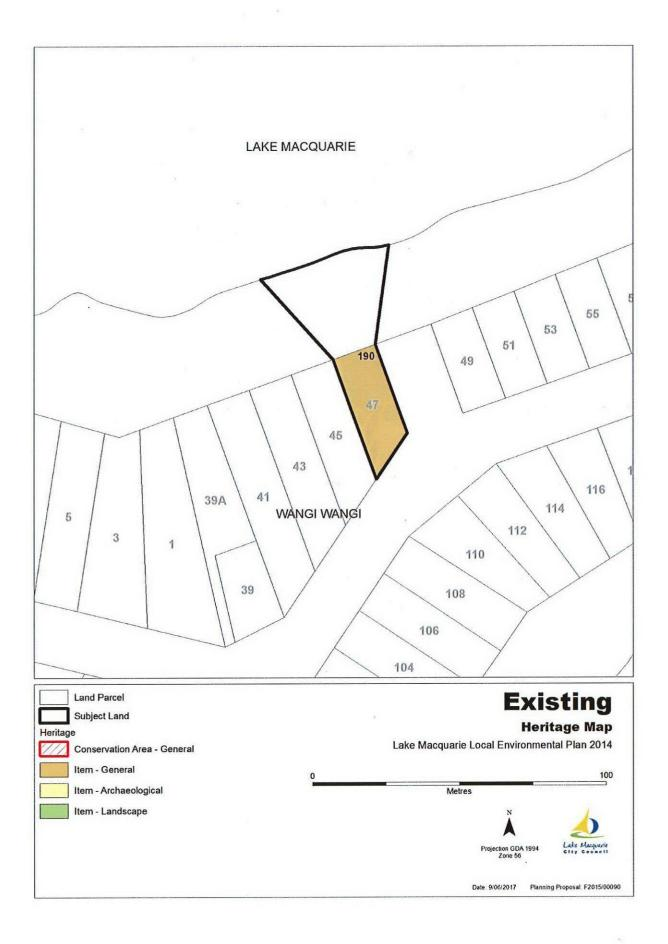


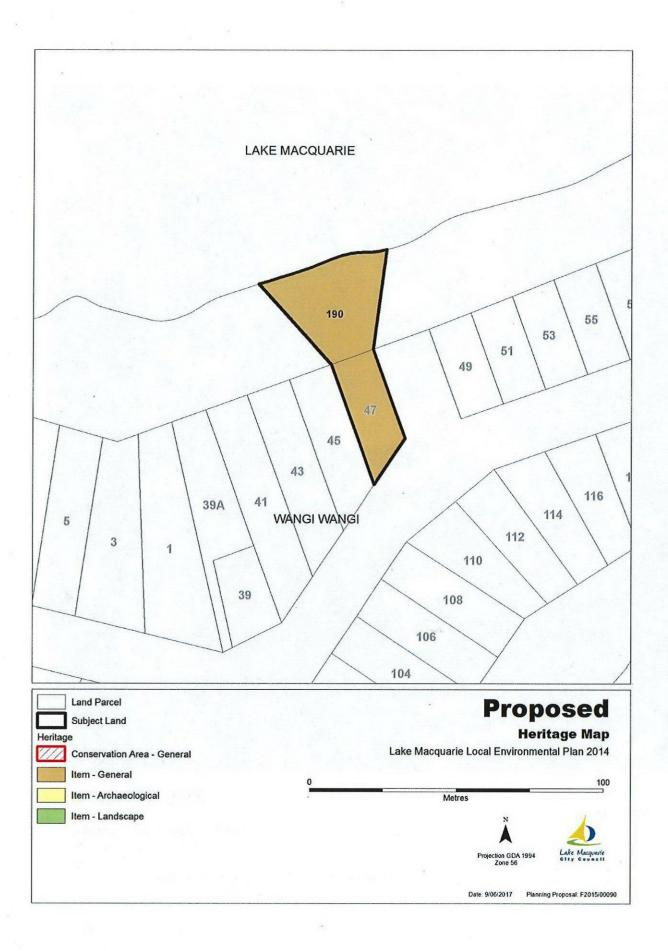




Item 190 – Wangi Wangi








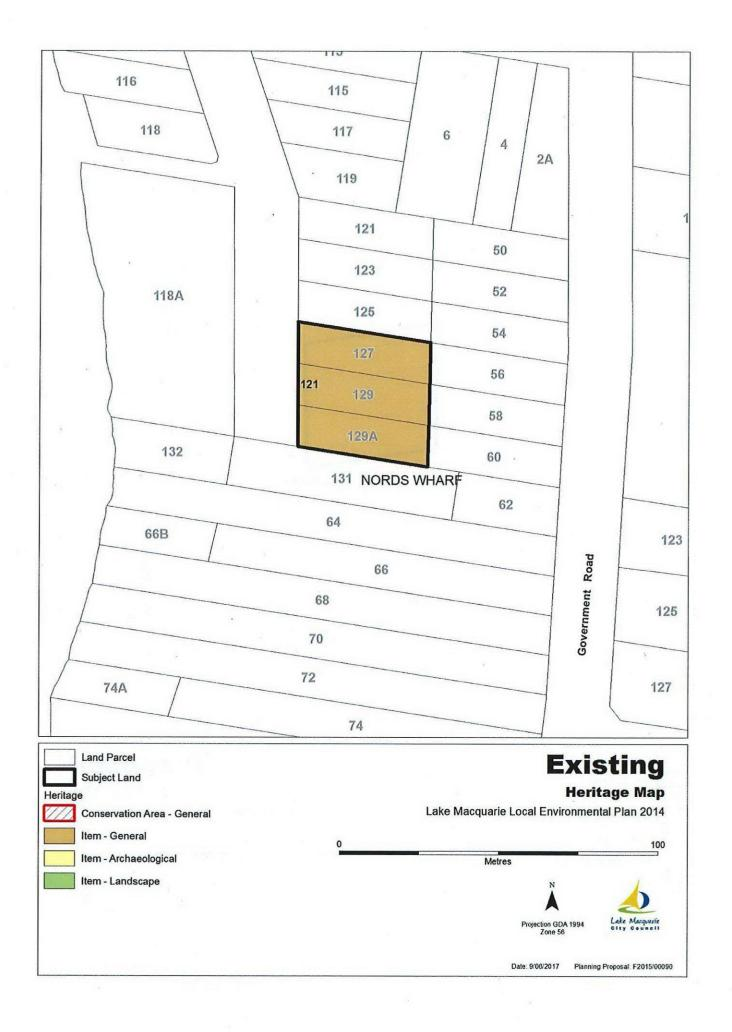
127, 129 and 129A Marine Parade, Nords Wharf

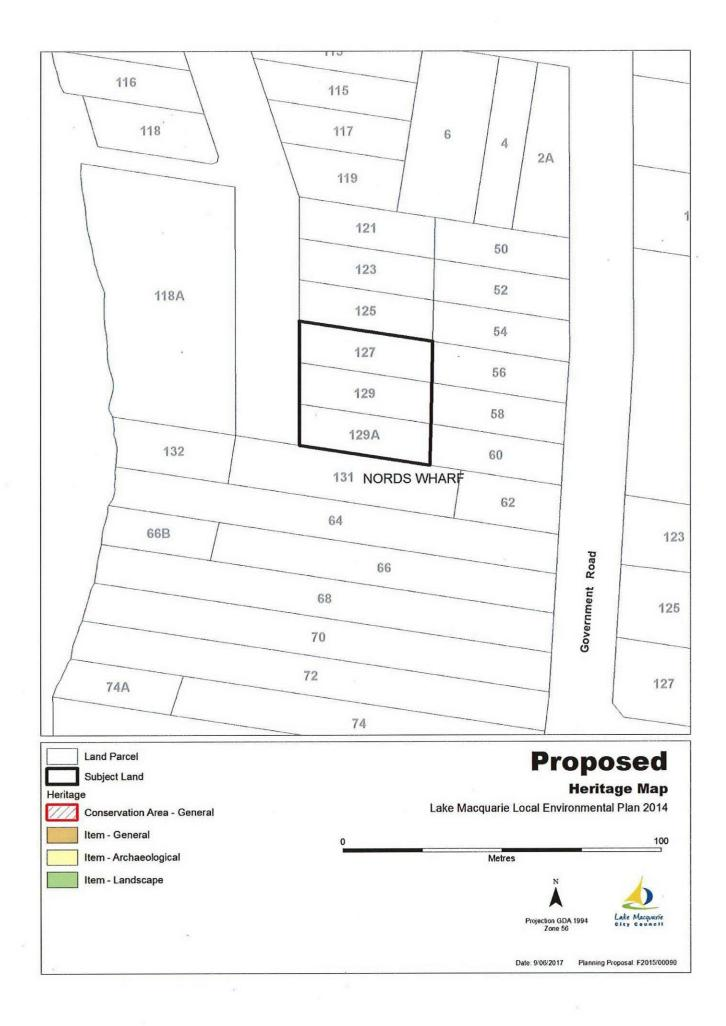


2014 Aerial Photography Sinclair Knight Merz 2014



Date: 9/06/2017 Planning Proposal: F2015/00090





Attachment 5 – Justification for being a 73A amendment

475-477 Lake Road, Argenton Lots 1 and 2 DP 125686	Misdescription		
531A Lake Road, Argenton Lot3, DP 577566	Obvious error as listed item does not exist at listed site. Has been relocated and listing should be adjusted accordingly		
House "Alida" – Lakeview Road, Boolaroo Lot 4, Section M, DP 3494	Misdescription		
3-9 Clarke Street, Catherine Hill Bay Lots 84-87 DP 33470	Misdescription		
19-21 Clarke Street, Catherine Hill Bay Lots 79 and 78 DP 222717	Misdescription		
23, 25 and 27 Clarke Street, Catherine Hill Bay Lots 1, 3 and 5, Section F, DP 163	Misdescription. Resolving an obvious error between listed items in the <i>LMLEP 2014</i> and surviving items on the site		
Four Pines Cottage – 75 Flowers Drive, Catherine Hill Bay Lots 5 and 7 DP 1180181	Resolving an obvious error between listed iten in the <i>LMLEP 2014</i> and surviving items on the site		
300 and 304-308 Charlestown Road, Charlestown Lots 2 and 4-6 DP 33470	Misdescription		
890A Freemans Drive, Freemans Waterhole Lot 80, DP 610602	Obvious error as listed item does not exist at listed site. Has been relocated and listing should be adjusted accordingly		
Cardiff Railway Workshops – 460 Main Road, Glendale Lot 100 DP 854050	Misdescription		
29 Helens Street, Holmesville Lot 16, Section N, DP 3442	Correction of obvious spelling error		
15 Haddon Crescent, Marks Point Lot 12 DP 1213011	Misdescription		
Morisset High School 133 Bridge Street, Morisset Lot 3, Section 40, DP758707	Misdescription		
Morisset Hospital – 84 Bridge Street, Morisset	Resolving a minor discrepancy between the Sate Heritage listing and the listing under the		

Lot 1 DP 880557	LMLEP 2014
Coast Guard Station - 3a Lambton Parade, Swansea Heads Lot 548 DP 39981	Misdescription
Teralba Cemetary – 62 and 64 Pitt Street, and 16 Cockle Crescent, Teralba	Misdescription
Lots 429, 430 and 441, DP 1228495	
Dobell House – 47 Dobell Drive, Wangi Wangi Lot 13 DP 8840	Resolving a minor discrepancy between the State Heritage listing and the listing under the <i>LMLEP 2014</i>
Wangi Power Station Complex	
Lots 100 and 101, DP 880089; Lots 2, 3, 4 and 6 DP810981, Lots 1, 2, 3 and 4 DP 1229937	Misdescription
5 and 7 Hyndes Street, West Wallsend Lots 1 and 2, DP 1230885	Misdescription
Awaba Railway Station Cottage – Lot 1 DP 1191531	Resolving a minor discrepancy between the Sydney Trains s170 register listing and the listing under the <i>LMLEP 2014</i>
Fossil Tree Sections – Venetia Avenue, Blackalls Parks	Obvious error as listed item does not exist at that site
Lot 6, DP 12604	
Nature Reserve – Burton Road, Tingira Heights	Correction of obvious spelling error
Lots 180 DP 755233	
127, 129 and 129A Marine Parade, Nords Wharf Lots 4, 5 and 6, DP 23483	Minor discrepancy between map layer and the written instrument

Tracey Godwin

From:	Samantha Hardie <shardie@lakemac.nsw.gov.au></shardie@lakemac.nsw.gov.au>
Sent:	Wednesday, 12 July 2017 10:03 AM
То:	DPE PSVC Hunter Mailbox
Subject:	Request for Amendment under Section 73A EP&A Act Submission
Attachments:	LMLEP 2014 Schedule 5 73A Amendments Proposal.DOCX

Dear Sir/Madam,

Lake Macquarie City Council formally request an amendment of the Lake Macquarie Local Environment Plan 2014 under section 70 and section 73A of the EP&A Act 1979. Please see attached for the submission.

A hardcopy signed submission has also been posted to you for your records.

Please advise if any additional supporting information is required.

Kind Regards,



Samantha Hardie Student Landuse Planner

P: 02 4921 0492 E: shardie@lakemac.nsw.gov.au

126-138 Main Road Speers Point NSW 2284 Box 1906 HRMC NSW 2310

💟 🞯 🐚 lakemac.com.au

This information is intended for the addressee only. The use, copying or distribution of this message or any information it contains, by anyone other than the addressee is prohibited by the sender.

Any views expressed in this communication are those of the individual sender, except where the sender specifically states them to be the views of Council.

Information provided to Council in correspondence, submissions or requests (verbal, electronic or written), including personal information such as your name and address, may be made publicly available, including via Council website, in accordance with the Government Information (Public Access) Act (GIPA Act) 2009.